TITLE of AGREEMENT	CWR in EURISCO
AGREEMENT NUMBER	L21ROM198
IMPLEMENTING PARTNER	Universidad Rey Juan Carlos
AUTHORS OF THE REPORT	José M. Iriondo, Ada Molina, Elena Torres,
	María Luisa Rubio, Guillermo Asens, Carlos
	Lara y Dolores Cuadra
DATE SUBMITTED	15/11/2023
TYPE OF REPORT	Final Technical Report
ABSTRACT (Maximum 200 words)	This final technical report covers the
	activities carried out along the project with a
	special emphasis on the period July 1 <sup>st</sup> –
	October 31 <sup>st</sup> , 2023. The main achievement of
	this period includes the completion of two
	deliverables that were due in this period:
	'Prepare a draft of the national database
	structure' and 'Collect and organize available
	data according to the agreed principles and
	data exchange format', specifically in terms
	of feeding content to specific descriptors of
	the database, such as those related with the
	administrative units in which the
	populations are located, elevation,
	biogeographic region, ecogeographic unit
	and whether the populations are in
	protected areas. We have made further
	progress in the tentative selection of 50
	most appropriate sites for the establishment
	of genetic reserves although the final
	proposal has not yet been discussed and
	agreed with the Ministry of Agriculture. We
	have sent the data on existing genetic
	reserves to EURISCO after approval by the
	Autonomous Community of Madrid. The
	Ministry of Agriculture requires that the
	sending of information to EURISCO is
	previously approved by the Autonomous
	Communities where the genetic reserves or
KEYWORDS	populations of interested are located. Country/Region: Spain
	Country/Region: Spain Crop(s): Crop Wild Relatives
	Subject: Extension of EURISCO for Crop Wild
	Relatives (CWR) <i>in situ</i> data and preparation
	of pilot countries' data sets: Spain





# Extension of EURISCO for Crop Wild Relatives (CWR) *in situ* data and preparation of pilot countries' data sets

Spain

**Final Technical Report** 

Reporting period: whole project with special emphasis on July 1<sup>st</sup> – October 31<sup>st</sup>, 2023

# Table of contents

Introduction	4
Deliverables due within the reporting period	4
Composition of the working team	4
Identify populations from the CWR priority list of the National Strategy for CWR conservation	5
Identify key public and private institutions for the organization of a national network of data providers	
Prepare a draft of the national database structure	7
Collect and organize available data according to the agreed principles and data exchange format1	1
Provide the data to EURISCO1	2
References1	3

## Introduction

This final report covers the activities carried out during the project with special emphasis to the period from 1<sup>st</sup> July to 31<sup>st</sup> October 2023 in the context of the project "Extension of EURISCO for Crop Wild Relatives (CWR) *in situ* data and preparation of pilot countries' data sets" in relation to its implementation in Spain. Further details on the activities carried out in previous periods can be obtained in the previously delivered Interim Technical Reports (1-3). The overall project aims to extend the EURISCO catalogue and prepare it to host and make the CWR *in situ* data provided by the European countries publicly available. It also intends to establish an agreed mechanism for data flow from national inventories to EURISCO, either through the existing National Inventory Focal Points or through a newly created network of specific CWR Focal Points. In parallel, a group of pilot countries is supported in the organization of their *in situ* data aflow and data gathering mechanisms, and also in the preparation of their *in situ* CWR data according to the standard requirements defined in this project. This new *in situ* leg of the EURISCO catalogue will be built in compliance with the 'FAIR principles' (findable, accessible, interoperable, and reusable data).

The activities carried out in the context of this project follow the recommendations indicated in the document "<u>Principles for the Inclusion of CWR Data in EURISCO</u>" agreed by project partners and the EURISCO Advisory Committee.

The key deliverables and activities to be implemented in the context of this project are:

- 1. Identify populations from the CWR priority list of the National Strategy for CWR conservation (31/03/2023).
- 2. Identify key public and private institutions for the organization of a national network of data providers (31/12/2022).
- 3. Prepare a draft of the national database structure (30/09/2023).
- 4. Collect and organize available data according to the agreed principles and data exchange format (15/11/2023).
- 5. Provide the data to EURISCO (15/11/2023).

## Deliverables due within the reporting period

- Prepare a draft of the national database structure (30/09/2023).
- Collect and organize available data according to the agreed principles and data exchange format (15/11/2023).
- Provide the data to EURISCO (15/11/2023).

## Composition of the working team

The AdAptA-Lab of the Rey Juan Carlos University has formed a team of researchers with expertise in conservation of crop wild relatives to participate in this project. The team is currently composed by José M. Iriondo, Carlos Lara-Romero, Elena Torres, María Luisa Rubio

Teso, Ada Molina, Dolores Cuadra and Guillermo Asens. Guillermo Asens was awarded a oneyear contract funded by the programme "Investigo" funded by the European Union – Next Generation EU. Fernando Pomeda also worked on this project until the end of February 2023. He was contracted using the funds available from this project. His contract started on 26 September 2022. Celia del Tío dedicated her master's thesis to the development of a proposal to identify the 50 most appropriate locations to establish a genetic reserve network in Spain. She defended her master's thesis on 17 July 2023.

# Identify populations from the CWR priority list of the National Strategy for CWR conservation

The taxa selected to identify the populations were obtained from the Crop Wild Relative (CWR) / Wild Food Plant (WFP) priority list included in Spain's <u>National Strategy for the Conservation</u> and Use of Crop Wild Relatives and Wild Food Plants, which was approved by the Ministry of Agriculture in July 2022 and published in November 2022. The Spanish CWR/WFP priority list contains 521 taxa delimited at the species level. The taxonomical nomenclature follows the <u>"Standard List" (*Lista Patrón*)</u> used by the Spanish public administration as a standard to be used in all public initiatives. This list is mostly based on the nomenclature used in *Flora iberica* (Castroviejo, 1986-2012).

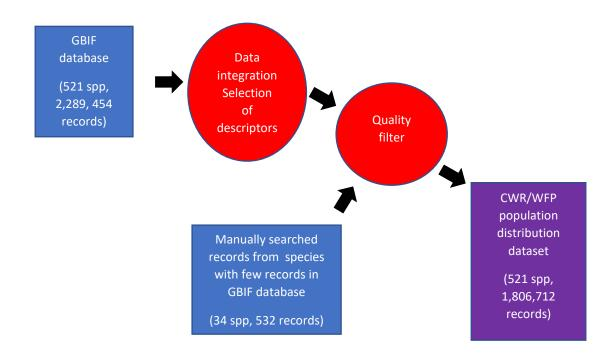
The information to identify the distribution of the populations of the 521 selected taxa was obtained from <u>GBIF database</u> with an automated procedure developed under the R statistical environment (R Core Team, 2022), using 'rGBIF' package (Chamberlain & Boettiger, 2017). GBIF is the largest global repository of wild species occurrences and includes records from many national and international sources. Most Spanish institutions upload data on plant distribution to GBIF so this is the most efficient way of obtaining the plant distribution data available for Spain. 90% of the selected taxa matched the accepted scientific name of GBIF backbone taxonomy. In this case, the query was performed using the scientific name and GBIF provided the records belonging to these scientific names or any other synonyms. The remaining 10% of taxa were considered synonyms according to the GBIF taxonomic backbone. Because in several cases these taxa were made equivalent to a broader taxonomic concept (*i.e.*, they were considered subspecies of the accepted scientific name by GBIF), we queried the database using the original scientific names of the Spanish standard list and discarded the records that contained synonym scientific names according to GBIF. These queries to GBIF database for the 521 taxa provided 2,289,454 records.

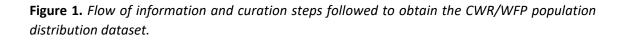
To obtain a high-quality dataset to be used in subsequent analyses, the downloaded data were filtered using additional scripts developed by the working team in the R environment. In these scripts, several criteria were applied to remove low-quality records, including those without geographic coordinates, with low accuracy of the geographic coordinates, with errors in the geographic coordinates, associated with cultivation and/or botanical gardens, with incompatible land uses (water bodies, perpetual ice, urban settings), and with error-prone taxonomical determination. At the same time, all records with the same geographic coordinates or within a 500m radius buffer were given the same population identifier (POPID). The decision to incorporate all records that fall within a 500m radius has already been used in previous scientific

research when there is no specific knowledge about the average pollination and seed dispersal distance corresponding to each of the target species (Iriondo, 2011).

During the semester corresponding to this report, the dataset has undergone additional quality reviews. The dataset currently contains 1,806,712 records corresponding to 611,612 populations (with a unique POPID identifying them), that covers all 521 species. The median number of populations is 290 and 25% have less than 70 populations, whereas another 25% of the species has more than 1,136 populations. With this work we complied in due time with the deliverable 'Identify populations from the CWR priority list of the National Strategy for CWR conservation', which was due in the third reporting period.

Figure 1 summarizes the flow of information and the data wrangling process followed to obtain the CWR/WFP population distribution dataset.





# Identify key public and private institutions for the organization of a national network of data providers

The purpose of this directory is to build a national network of contacts from the different public administrations and private organizations that could, on the one hand, contribute to the verification of the distribution data obtained through searches in the most important national and international databases, and on the other hand, facilitate the establishment of genetic reserves.

The directory was compiled in the second reporting period since this deliverable had to be finalized by 31/12/2022. It includes representatives from both the Ministry of Agriculture and of Ecological Transition, National Parks Autonomous Agency, wildlife, agriculture, livestock trails and environmental education departments of the 17 autonomous communities, also from national biodiversity databases, and NGO's and Foundations related to organic agriculture, ecosystem restoration and land custody, amongst others.

In the past months since the last interim report, we have increased the number of contacts concerning public authorities from the autonomous communities of Spain. Accordingly, the list has increased from 172 to 203 contacts. We are planning to write a newsletter to all of them by the end of this year to inform them about all the achievements we have made through the ECPGR project. The resulting database can be found <u>here</u>.

## Prepare a draft of the national database structure

Our working team is committed to having the Spanish national in situ database built in compliance with the 'FAIR principles' of findable, accessible, interoperable, and reusable data, and has proposed a data flow scheme that is represented in Figures 2 and 3. At the beginning of the process, the data coming from the different sources needs to be integrated into a common structure and handled to filter out the records of insufficient quality. This leads to the generation of the CWR distribution database. Using this database in conjunction with the protected area network layer and the ecogeographic land characterization map (ELC map) as a proxy for identifying populations with different genetic adaptations within species, we have used richness and complementarity analyses to select the most appropriate wild populations for the establishment of genetic reserves (Figure 2). Both the most appropriate wild populations identified and the populations of threatened legally protected CWR that are already conserved in situ —because of the implementation of recovery plans for threatened species— are candidate populations for the establishment of genetic reserves through a top-down approach (*i.e.*, the initiative is taken by national or autonomic administration and legislation). Additional candidate populations for the establishment of genetic reserves can arise from a bottom-up approach involving farmers or, municipalities at a local scale. They may also arise from initiatives taken by specific interest groups linked to a particular crop (Figure 3).

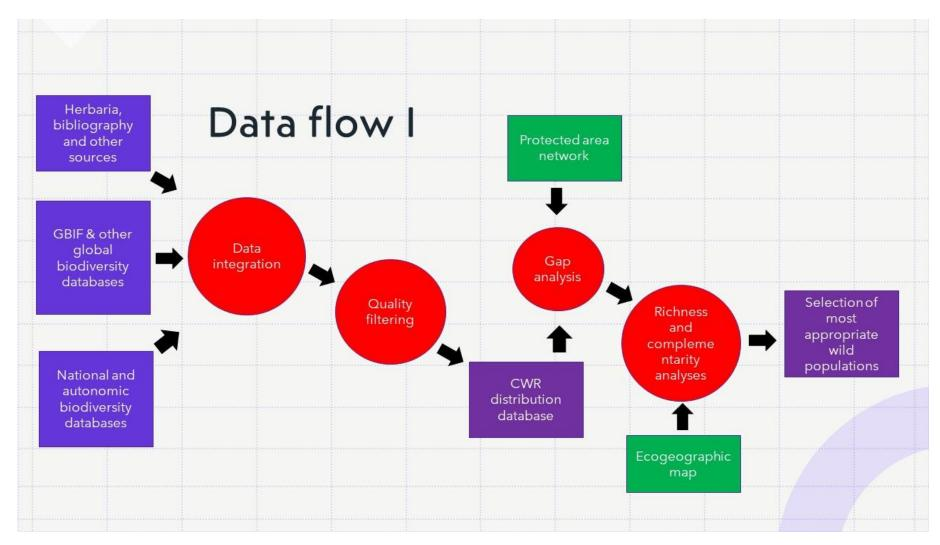
In the past reporting period, we completed a draft of the data management plan of the Spanish Inventory of *In Situ* Crop Wild Relatives and Wild Food Plants, which can be accessed <u>here</u>. This data management plan contains information about the objectives of the project, the type and formats of data collected, the types and formats of data generated, the origin of data, the expected size of data, the provisions made to approach de FAIR principles, allocation of resources, data security and ethical aspects. This draft data management plan is be presented on November 17<sup>th</sup> to the competent authorities leading the National Program on Plant Genetic Resources in the Ministry of Agriculture for further discussion and approval.

Additional work has been undertaken concerning both the selection of descriptors and the preparation of the database structure. After further review, out of the 74 descriptors we selected in the second reporting period, we ended up with 69. These include 38 of the 40 descriptors detailed in Annexes I and II of the document "Principles for the inclusion of CWR Data in EURISCO", leaving out the SUBTAXA and SUBAUTH descriptors. These two have been left

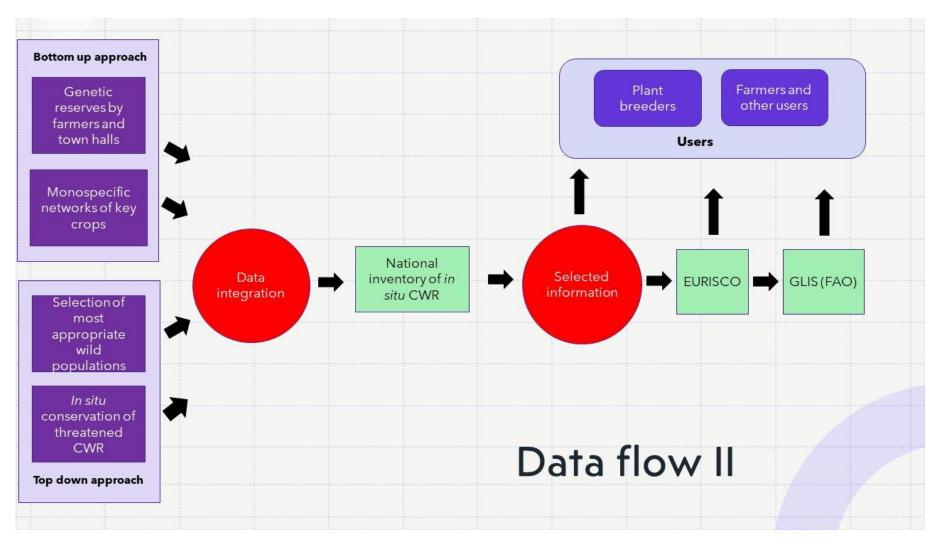
out because the Spanish CWR/WFP priority list only includes taxa defined at the species level. At the same time, we have thoroughly worked on the database structure going through several versions until we have reached version 8, which is the one we present at the end of this report in Annex 1. The present database model is structured in three major subject areas, namely 'Taxon Information', 'Population Information' and 'Observation Records'. These subject areas are then composed of several entities in which the different attributes/descriptors are included.

With this work we have complied with the deliverable 'Prepare a draft of the national database structure', which was due on 30/09/2023. In the last months since the last interim report, we have improved the database structure and content following a commission from the Ministry of Agriculture. In addition to the previous database structure, we have added a "biological traits" component with 11 descriptors, an "ecological traits" component with 12 descriptors, and a "plant breeding" component with 13 descriptors. They are all included in the "Taxon information" level. We have published the resulting metadata information at the GBIF node of Spain: <a href="https://ipt.gbif.es/resource?r=psc-psua">https://ipt.gbif.es/resource?r=psc-psua</a>

We are currently testing the implementation of the database in MongoDB, a NoSQL, schemaless, document database used to build highly scalable internet applications that can work with the json text-based data exchange format. This platform provides high performance in the query operations to select the data necessary to integrate into other data sources such as the National Inventory. In addition, the used data format is JSON, which allows interoperability. Each value is stored with its description, which makes it possible to understand the content of the data and thus, share the data effectively.



*Figure 2.* Data flow from sources of information to the generation of the CWR distribution database and the selection of most appropriate wild populations for the establishment of genetic reserves for in situ conservation



**Figure 3.** Data flow from different approaches when establishing genetic reserves for the creation of the National Inventory of in situ CWR. Subsequently, selected information from the National Inventory is made available to the users directly through national portals or indirectly through EURISCO and GLIS.

# Collect and organize available data according to the agreed principles and data exchange format

In the third reporting period we completed preliminary data for most descriptors at taxon level and also reviewed and updated the contents of the RELATEDCROP, GENEPOOL and LEGSTATUS descriptors. It is worth noting that the current knowledge about the crossability between CWR species and their crops is still low. The most updated source of information available is <u>GRIN-Global</u> although we have also used the <u>inventory of Harlan & de Wet</u> because of its simplicity. However, it lacks information about the CWR of many genera, especially those that are not related to human food and forage and fodder crops. In our database, 55% of the priority CWR/WFP species do not have information associated to the GENEPOOL descriptor. We have performed bibliographic searches for some genera to obtain additional genepool information to what is available in GRIN-Global.

Some of the population-level data has been completed with the information obtained from GBIF. In addition, we have fed population-level data with information obtained from thematic layers based on the geographic coordinates of the populations. This includes the descriptors ADM1 and ADM2, concerning administrative units, ELEVATION, BIOGEOGRAPHIC, ECOGEOGRAPHIC and SITEPROT. Further details about the definition of these descriptors are presented in Annex 1.

To select the 'most appropriate wild populations' (sensu Maxted et al., 2015), i.e. candidate locations to promote the establishment of genetic reserves with the collaboration of the departments of agriculture and environment from the autonomic public administrations, we first generated an ecogeographical land characterization map (herein, ELC) of Spain to characterize the territory in different ecogeographical units. Assuming that the heterogeneity in environmental pressures shapes the distribution patterns of adaptive genetic diversity among the populations of each species, the different ecogeographical units in which a species occurs constitute a proxy to the adaptive genetic diversity existing among populations. We used the "ELCmaps" tool of CAPFITOGEN3 (Parra Quijano et al., 2021) to generate an ELC map which contained 27 different ecogeographical units. The next step was to exclude from the analysis those species that currently have legal protection under European, national, or subnational regulations. These regulations establish an obligation to monitor in situ their populations and, for the highest protection categories, also the implementation of recovery plans including in situ conservation actions. With the remaining species, *i.e.* those that are not legally protected, we conducted a gap analysis by combining layers of both protected natural areas and Natura 2000 sites in Spain to finally select those populations that occur in protected areas. These populations are more suitable for long-term in situ conservation and less vulnerable to human interventions. Considering each combination of "target species – ecogeographical unit" as the conservation target, we then conducted a complementarity analysis using the "Complementa" tool of CAPFITOGEN3. We used 1x1km cells as the basic unit to carry out the complementarity analysis. The first 50 1x1km cells in the ranking provide the highest number of "target species – ecogeographical unit" combinations in the lowest number of sites. Therefore, they were tentatively selected as the candidate sites to establish genetic reserves in Spain. These 50 tentative candidate sites would conserve 3,967 populations, 2,878 target "species -Agreement no. L21ROM198 – "3<sup>rd</sup> Interim Technical Report [01 Jan 2023 – 30 Jun 2023] Page 11

ecogeographical unit" combinations and 321 CWR/WFP species. This represents 45% of the target "species – ecogeographical unit" combinations and 82% of the target species.

In the last reporting period, we have created a new ecogeographical land characterization (ELC) map, changing from the previous one that categorized Spain in 27 ecogeographical units to a new one that structures the territory in 13 ecogeographical units. This reduces the number of target conservation units and makes more achievable the generation of a network of genetic reserves that represents all the conservation targets. We have also explored different species-based or "species – ecogeographical unit" combination-based approaches in the complementarity analysis to find out which of them provides optimal results. The best alternative we have found so far uses the 13 category ELC with a species-based approach. It has a coverage of 94.8% of the target species and 36.7% of the "species – ecogeographical unit combinations". Meanwhile we have also obtained substantial information about populations that are currently actively in situ conserved because they belong to legally protected species due to the threat status. We can state that this deliverable has now been correctly achieved at this point.

The records of the populations of the <u>genetic reserves established</u>, 'most appropriate CWR/WFP populations', and legally protected species that are actively *in situ* conserved have been completed with information corresponding to the NICODE, MNGINSTCODE, PUID, SAMPSTAT, POPSRC, CONSACTION, MLSSTAT, MNGINSTNAME, LIAISONCODE, LIAISONNAME, OTHERNUMB, HERBCODE, HERBNAME, SPECNUMB, and LINKS descriptors.

Finally, we have implemented a database version control that tracks every change made to the database and conserves the different versions.

## Provide the data to EURISCO

We have followed the guidelines provided in the document ECPGR "<u>Principles for the Inclusion</u> of <u>CWR Data in EURISCO</u>". We have also downloaded the <u>template</u> provided by ECPGR to send the information to EURISCO and checked that we can easily provide these data to EURISCO from the contents of our database. The critical issue here is to decide which "*in situ* accessions" are sent to EURISCO.

We were certain to send the records corresponding to populations conserved in genetic reserves. However, the Ministry of Agriculture demands that the sending of these data must be done with the previous approval of the environmental and agriculture authorities of the Autonomous Communities where they are located. We asked the authorities of Madrid Region for permission to send EURISCO the information regarding the currently existing genetic reserves. The Ministry of Agriculture was actively involved in trying to get this approval as soon as possible. Finally, we received a verbal approval on 13 November 2023. This dataset was sent to EURISCO through Stephan Weise's email on 14/11/2023.

In parallel, we have discussed with the Ministry of Agriculture whether we can send the records corresponding to populations actively in situ conserved of legally protected species (and what information can be included) and the records corresponding to populations indirectly in situ conserved because they are characteristic species of habitats protected by the Habitats Agreement no. L21ROM198 – "3<sup>rd</sup> Interim Technical Report [01 Jan 2023 – 30 Jun 2023] Page **12** 

Directive. We have also proposed to send EURISCO the records corresponding to the 50 sites tentatively selected for the creation of a national network of genetic reserves following MAWP criteria (that is maximizing the concentration of target conservation units in the least number of sites in protected areas). The Ministry of Agriculture has decided that this matter will be discussed in the next annual meetings of the Commission for access to genetic resources and the Commission of the National Programme on Plant Genetic Resources to take place at the beginning of 2024.

Depending on the criteria adopted after the meeting discussions, we will be able to provide the following data in addition to the 27 populations corresponding to currently existing genetic reserves that have already been sent:

- An addition of 2968 populations corresponding to our current proposal of 50 sites tentatively selected for the creation of the national network of genetic reserves. These population data could be restricted to select those populations corresponding to those sites that are more likely to become genetic reserves due to the perceived interest of the autonomous communities that manage them.

- An addition of 15877 populations of CWR that are characteristic species of habitats protected by the Habitats Directive that indirectly actively in situ conserved in Natura 2000 sites of Spain. The species are not legally protected, but the habitats are. This may somewhat hinder the access to the material.

- An addition of 4428 populations corresponding to legally protected CWR species at the national and/or autonomous community that are, in theory, are subjected to at least periodic monitoring. These species are legally protected and access to the material would prove to be very difficult.

After this decision is taken at the level of the Ministry of Agriculture, we will also be required to obtain approval by each Autonomous Community that holds at least one population of this dataset. As soon as the approvals are obtained, we will send EURISCO these data updating the existing information.

## References

Castroviejo, S. (Coord. Gen.) (1986-2022). Flora Iberica 1-21. Real Jardín Botánico, CSIC, Madrid.

Chamberlain S, Boettiger C (2017). R Python, and Ruby clients for GBIF species occurrence data, PeerJ PrePrints <u>https://doi.org/10.7287/peerj.preprints.3304v1</u>.

Iriondo, JM Coord. (2011). Atlas y Libro Rojo de la Flora Vascular Amenazada de España. Manual de metodología del trabajo corológico y demográfico. Dirección General de Medio Natural y Política Forestal (Ministerio de Medio Ambiente, y Medio Rural y Marino)-Sociedad Española de Biología de la Conservación de Plantas. Madrid, 70 pp.

Maxted N, Avagyan A, Frese L, Iriondo JM, Magos Brehm J, Singer A, Kell SP. (2015). ECPGR Concept for in situ conservation of crop wild relatives in Europe. Wild Species Conservation in Agreement no. L21ROM198 – "3<sup>rd</sup> Interim Technical Report [01 Jan 2023 – 30 Jun 2023] Page **13** 

Genetic Reserves Working Group, European Cooperative Programme for Plant Genetic Resources, Rome, Italy.

Parra Quijano, M., Iriondo, J.M., Torres, M.A., López, F., Phillips, J., Kell, S. (2021). CAPFITOGEN3: Una caja de herramientas para la conservación y promoción del uso de la biodiversidad agrícola. Universidad Nacional de Colombia, Sede Bogotá - Facultad de Ciencias Agrarias.

R Core Team (2022). R: A language and environment for statistical computing. R Foundation for Statistical Computing, Vienna, Austria. URL <u>https://www.R-project.org/</u>.

Annex 1. National Inventory of Crop Wild Relatives and Wild Food Plants of Spain (CWR-V8). Logical database model documentation.

## Contents

1.	Model details	18
2.	Entities	20
	2.1. Entity TAX_USES	20
	2.2. Entity RELATEDCROP	20
	2.3. Entity POPULATION	21
	2.4. Entity MANAGEMENT	24
	2.5. Entity HERBARIUM	26
	2.6. Entity LINKS	27
	2.7. Entity SITEDESCRIPTION	27
	2.8. Entity RECORD	29
	2.9. Entity TAXON	30
	2.10. Entity CONSERVATION MEASURES	32
	2.11. Entity EX SITU CONSERVATION	33
	2.12. Entity INVENTORY	33
3.	Entity relationships	37
	3.1. Entity relationship HERBARIUM_RECORD	37
	3.2. Entity relationship RECORD_SITEDESCRIPTION	37
	3.3. Entity relationship RELATEDCROP_TAXON	37
	3.4. Entity relationship TAXON_USES	37
	3.5. Entity relationship LINKS_POPULATION	37
	3.6. Entity relationship RECORD_POPULATION	37
	3.7. Entity relationship RECORD_TAXON	38
	3.8. Entity relationship EX SITU CONSERVATION_POPULATION	38
	3.9. Entity relationship INVENTORY_MANAGEMENT	38
	3.10. Entity relationship CONSERVATION MEASURES_INVENTORY	38
4.	Areas	39
	4.1. Area Taxon Information	39
	4.2. Area Population Information	39
	4.3. Area Observation records	39

## 1. Model details

Model name: CWR-V8

Created with Vertabelo.com

The **purpose** of the data collection is to generate a database for the Spanish Inventory of In Situ Conserved Crop Wild Relatives (CWR) and Wild Food Plants (WFP) following the FAIR principles and to transfer a selected part of this information to EURISCO's database (https://eurisco.ipk-gatersleben.de/apex/f?p=103:1:0:::::) according to the principles stated in the technical report "Principles for the inclusion of CWR data in EURISCO" (https://www.ecpgr.cgiar.org/resources/ecpgr-publications/publication/principles-for-theinclusion-of-cwr-data-in-eurisco-2022). The targeted CWR and WFP are those indicated in Spain's priority list of the National Strategy for Conservation and Use of Crop Wild Relatives and Wild Food Plants (https://www.mapa.gob.es/es/agricultura/temas/medios-deproduccion/mapa estrategiadeconservacion 04 tcm30-636650.pdf).

The present database model is structured in three major subject areas, namely 'Taxon Information', 'Population Information' and 'Observation Records' (Figure 1). These subject areas are then composed of several entities in which the different attributes are included. The relationships between entities are of the types 'one to one' and 'one to many'.

The purpose of the database is to identify and select a set of CWR/WFP populations that are, either being actively *in situ* conserved or especially valuable and should be considered for *in situ* conservation in genetic reserves by the public administration. The process to obtain this information starts with the download of occurrence records from different global, regional, national and local sources, especially from GBIF. Then, these data are curated and aggregated to the population level, considering that occurrence records that are less than 500m apart from each other could belong to a single population. Additional information is fed to the database through GIS tools by intersecting the geographical coordinates of the populations with thematic layers. On the other hand, relevant information concerning the legal protection status and threat categories of the species has been gathered from other sources. The application of different criteria allows the selection of populations that are included in the National Inventory. Therefore, the Inventory entity in the database model appears as an inheritance of the Population entity, indicating that only a subset of the population records acquires the attributes included in the Inventory entity.

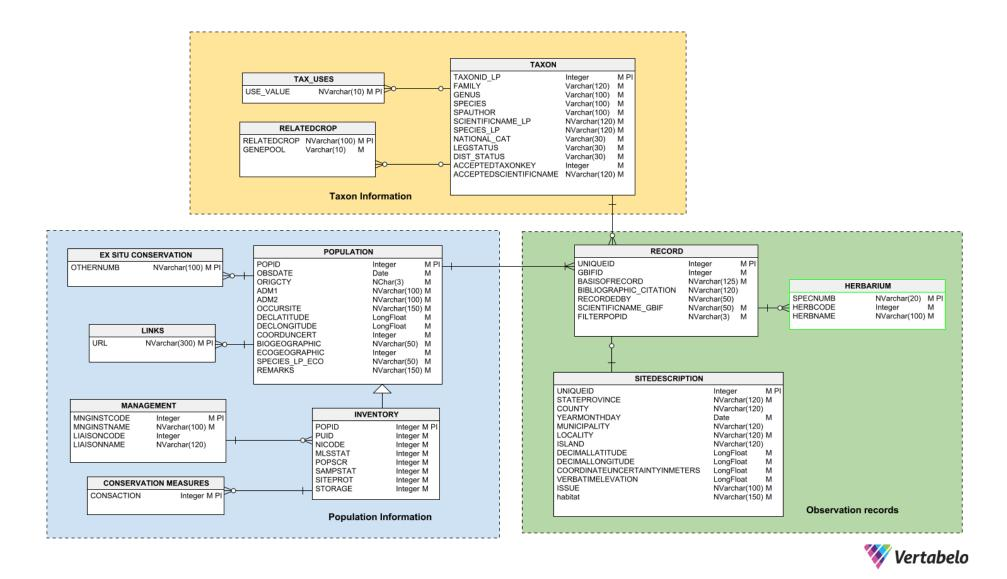


Figure 1. General overview of the database model of the National Inventory of Crops Wild Relatives and Wild Food Plants of Spain

Agreement no. L21ROM198 – "3<sup>rd</sup> Interim Technical Report [01 Jan 2023 – 30 Jun 2023] Page 19

## 2. Entities

#### 2.1. Entity TAX\_USES

**Description:** What is the plant used for. CWR: crop wild relative; WFP: wild food plant; OTHER: other ecosystem services. Multiple entries are separated by a semicolon (;) without space. NOTE: This descriptor should be used when NIs contain records of wild plants other than crop wild relatives.

#### 2.1.1. Attributes

Attribute name	Туре	Is mandatory	Is primary identifier	Description
USE_VALUE	NVarchar(10)	yes	Yes	CWR: crop wild relative; WFP: wild food plant; OTHER: other ecosystem services

#### 2.2. Entity RELATEDCROP

Description: The scientific name(s) of the crops to which the taxon is related.

#### 2.2.1. Attributes

Attribute name	Туре	Is mandatory	Is primary identifier	Description
RELATEDCROP	NVarchar(100)	yes	Yes	Multiple entries are separated by a semicolon (;) without space. Example: Brassica oleracea L.;Brassica juncea (L.) Czern. NOTE: Depending on the interests of each country, alternative crop classification systems may be used. When possible, use the list of

				crop names used by GRIN.
GENEPOOL	Varchar(10)	yes	No	GP1: primary; GP2: secondary; GP3: tertiary

## 2.3. Entity POPULATION

**Description:** This entity includes the geographic and temporal attributes that are related to each known population of the CWR/WFP species of the Catalogue.

#### 2.3.1. Attributes

Attribute name	Туре	Is mandatory	Is primary identifier	Description
POPID	Integer	yes	yes	The identifier (sequential number or code) that the National Inventory uses to identify each population. Each distinct population should be given a population unique identifier. NOTE: This descriptor is mandatory for upload to EURISCO.
OBSDATE	Date	yes	no	The most recent date the population was observed. YYYY: year; MM: month; DD: day. Missing data (MM or DD) should be indicated with '00' [double zero]. NOTE: This descriptor is considered mandatory in the FAO list.
ORIGCTY	NChar(3)	yes	no	Country where the CWR population was observed or inventoried. Use the Three-letter ISO 3166-1 code of the country where the site is located. NOTE: This descriptor is considered mandatory in the FAO list.
ADM1	NVarchar(100)	yes	no	Official name of the administrative level below country level (ORIGCTY) which

	[	[		гv
				corresponds to the occurrence site. In Spain, it corresponds to Autonomous Community. This value has been extracted for each population record using GIS tools. Official name of the
ADM2	NVarchar(100)	yes	no	administrative level below the ADM1 level. In Spain, it corresponds to Province. This value has been extracted for each population record using GIS tools.
OCCURSITE	NVarchar(150)	yes	no	Location information below the country level that describes the site where the population sample was observed, inventoried or collected, preferably in English. This might include the distance in km and direction from the nearest town, village or map grid reference point, (e.g. 7km south of Curitiba in the state of Parana). NOTE: This descriptor may be used to indicate the extension of the population in the case of ubiquitous widespread taxa.
DECLATITUDE	LongFloat	yes	no	Latitude of the site expressed in decimal degrees. Positive values are north of the Equator; negative values are south of the Equator (e.g44.6975). NOTE: Latitude and longitude should be provided using the WGS84 datum, as this is the standard used by GBIF.
DECLONGITUDE	LongFloat	yes	no	Longitude of the site expressed in

<b></b>				
				decimal degrees. Positive values are east of Greenwich Meridian; negative values are west of Greenwich Meridian (e.g120.9123). NOTE: Latitude and longitude should be provided using the WGS84 datum, as this is the standard used by GBIF. Uncertainty associated with the coordinates in
COORDUNCERT	Integer	yes	no	metres. Leave the value empty if the uncertainty is unknown. NOTE: This descriptor may also be used to indicate the extension of the population in the case of ubiquitous widespread taxa.
BIOGEOGRAPHIC	NVarchar(50)	уes	no	Biogeographic region in which the population occurs: Atlantic (ATL), Mediterranean (MED), Alpine (ALP) and Macaronesian (MAC). Obtained by intersecting the geographic coordinates of the population with a map of the biogeographic regions in a GIS
ECOGEOGRAPHIC	Integer	yes	no	Ecogeographic category of each population. Numeric value given between 1 and 27, a number for each created category.
SPECIES_LP_ECO	NVarchar(50)	yes	no	Indicates the combination between the category Species_LP and the ECOGEGRAPHIC number given for each population.
REMARKS	NVarchar(150)	yes	no	The Remarks field is used to add notes or to elaborate on descriptors with value 99 or 999 (= Other). Prefix

		remarks with the field name they refer to and a colon (:) without space (e.g. SITESTAT:riverside). Distinct remarks referring to different fields are separated by
		semicolons without space.

#### 2.4. Entity MANAGEMENT

 $\ensuremath{\text{Description:}}$  Information about the institutions in charge of managing the site where the wild population occurs

#### 2.4.1. Attributes

Attribute name	Туре	Is mandatory	Is primary identifier	Description
MNGINSTCODE	Integer	уes	yes	FAO WIEWS code of the institution responsible for the population (e.g. protected area authority, nature reserve manager, national park manager, private landowner, etc.). NOTE: This descriptor is new and mandatory for upload to EURISCO.
MNGINSTNAME	NVarchar(100)	yes	no	Name and short address of the institution responsible for the population, to be used if the previous file is

-				A MARTIN MARTIN
				empty. NOTE: the
				description
				was changed
				from the FAO
				list.
				FAO WIEWS
				code of the
				institution
				that can
				liaise
				between the
				organization
				managing the
				CWR
				population
				and the
				interested
				user to
LIAISONCODE	Integer	no	no	facilitate
				access to
				the
				material.
				NOTE: If
				this and the
				next field
				are empty,
				the managing
				organization
				can be
				approached
				for access.
				Name, and
				brief
				address, of
				the
				institution
				that can
				liaise
				between the
				organization
				managing the
				CWR
				population
LIAISONNAME	NVarchar(120)	no	no	and the
				interested
				user. NOTE:
				If this and
				the previous
				field are
				empty, the
				managing
				institute
				can be
				approached
				for access.
			1	IUI ACCESS.

2.4.2. Entity identifiers

Entity identifier name	Attributes	Description
MANAGEMENT_ak_1	LIAISONCODE	

## 2.5. Entity HERBARIUM

**Description:** This entity holds information about the herbarium specimens related to the observation records held in public herbaria

#### 2.5.1. Attributes

Attribute name	Туре	Is mandatory	Is primary identifier	Description
SPECNUMB	NVarchar(20)	yes	Yes	This is the unique identifier for herbarium specimens collected and is assigned when a specimen is entered into the collection. NA values allowed
HERBCODE	Integer	yes	No	Index Herbariorum code of the herbarium that holds a herbarium specimen of the population. NA values allowed.
HERBNAME	NVarchar(100)	yes	No	Name of the herbarium that holds herbarium specimens of the population. This descriptor should only be used if HERBCODE is empty.

#### 2.5.2. Entity identifiers

Entity identifier name	Attributes	Description
HERBARIUM_ak_1	HERBCODE	

## 2.6. Entity LINKS

 $\ensuremath{\text{Description:}}\xspace$  Links where additional information about the CWR population can be found

#### 2.6.1. Attributes

Attribute name	Туре	Is mandatory	Is primary identifier	Description
URL	NVarchar(300)	yes	Yes	One or more URLs where further information about the CWR can be found. Multiple values are separated by a semicolon without space. NOTE: Only use one URL where the associated information remains updated.

## 2.7. Entity SITEDESCRIPTION

Description: Site description where CWR population was observed or inventoried

#### 2.7.1. Attributes

Attribute name	Туре	Is mand atory	Is prim ary ident ifier	Description
UNIQUEID	Integer	yes	yes	Unique record identifier. Provided by the research team maintaining the database.
STATEPROVINCE	NVarcha r(120)	yes	no	The name of the next smaller administrative region than country (state, province, canton, department, region, etc.) in which the Location occurs. For detailed information and examples, please

	1			
				visit: https://dwc.tdwg.org/terms/. NA values allowed.
COUNTY	NVarcha r(120)	no	no	The full, unabbreviated name of the next smaller administrative region than stateProvince (county, shire, department, etc.) in which the Location occurs. For detailed information and examples, please visit: https://dwc.tdwg.org/terms/. NA values allowed.
YEARMONTHDAY	Date	yes	no	Date of the observation formed by adding year, month and day fields of GBIF
MUNICIPALITY	NVarcha r(120)	no	no	The full, unabbreviated name of the next smaller administrative region than county (city, municipality, etc.) in which the Location occurs. Do not use this term for a nearby named place that does not contain the actual location. For detailed information and examples, please visit: https://dwc.tdwg.org/terms/. NA values allowed.
LOCALITY	NVarcha r(120)	yes	no	The specific description of the place. For detailed information and examples, please visit: https://dwc.tdwg.org/terms/. NA values allowed.
ISLAND	NVarcha r(120)	no	no	The name of the island on or near which the Location occurs. For detailed information and examples, please visit: https://dwc.tdwg.org/terms/. NA values allowed.
DECIMALLATITUDE	LongFlo at	yes	no	The geographic latitude (in decimal degrees, using the spatial reference system given in geodeticDatum) of the geographic center of a Location. Positive values are north of the Equator, negative values are south of it. Legal values lie between -90 and 90, inclusive. NA values not allowed. For detailed information, please visit: https://dwc.tdwg.org/terms/
DECIMALLONGITUDE	LongFlo at	yes	no	The geographic longitude (in decimal degrees, using the spatial reference system given in geodeticDatum) of the geographic center of a Location. Positive values are east of the Greenwich Meridian, negative values are west of it. Legal values lie between - 180 and 180, inclusive.
COORDINATEUNCERT AINTYINMETERS	LongFlo at	yes	no	The horizontal distance (in meters) from the given decimalLatitude and decimalLongitude describing the smallest circle containing the whole of the Location. Leave the

				value empty if the uncertainty is unknown, cannot be estimated, or is not applicable (because there are no coordinates). Zero is not a valid value for this term.
VERBATIMELEVATIO N	LongFlo at	yes	no	The original description of the elevation (altitude, usually above sea level) of the Location. For further information on this field, please visit: https://dwc.tdwg.org/terms/#dwc:coo rdinateUncertaintyInMeters
ISSUE	NVarcha r(100)	yes	no	Any issue found during processing and interpretation or the record. See https://gbif.github.io/gbif- api/apidocs/org/gbif/api/vocabulary /OccurrenceIssue.html for possible values.
habitat	NVarcha r(150)	yes	no	A category or description of the habitat in which the event occurred. NA values allowed. For further information, please visit: https://dwc.tdwg.org/terms/

## 2.8. Entity RECORD

**Description:** Observation records

#### 2.8.1. Attributes

Attribute name	Туре	Is mandat ory	Is prima ry identif ier	Description
UNIQUEID	Integer	yes	yes	Unique record identifier. Provided by the research team maintaining the database.
GBIFID	Integer	yes	no	Numerical, stable identifier assigned by GBIF to an Occurrence record. For detailed information, please visit: https://gbif.github.io/dwc- api/apidocs/org/gbif/dwc/terms/G bifTerm.html
BASISOFRECORD	NVarchar( 125)	yes	no	The specific nature of the data record. This could be a human observation, a preserved specimen, among others. For further information, please visit: https://dwc.tdwg.org/terms/ If BASISOFRECORD=herbarium specimen then HERBARIUM link exists;
BIBLIOGRAPHIC_CI TATION	NVarchar( 120)	no	no	A bibliographic reference for the resource as a statement indicating how this record should be cited (attributed) when used. From Dublin Core,

				"Recommended practice is to include sufficient bibliographic detail to identify the resource as unambiguously as possible." The intended usage of this term in Darwin Core is to provide the preferred way to cite the resource itself - "how to cite this record". Note that the intended usage of dcterms:references in Darwin Core, by contrast, is to point to the definitive source representation of the resource - "where to find the as-close-to- original reference, if one is available.
RECORDEDBY	NVarchar( 50)	no	no	A list (concatenated and separated) of names of people, groups, or organizations responsible for recording the original Occurrence. The primary collector or observer, especially one who applies a personal identifier (recordNumber), should be listed first.
SCIENTIFICNAME_G BIF	NVarchar( 50)	yes	no	Scientific name with author according to source providing data to GBIF (which may differ to acceptedScientificName_GBIF)
FILTERPOPID	NVarchar( 3)	yes	no	Field that indicates if the record is selected as representative of the population. Yes: when the record provides the coordinates for the population. No: otherwise

#### 2.8.2. Entity identifiers

Entity identifier name	Attributes	Description
RECORD_ak_1	GBIFID	

## 2.9. Entity TAXON

**Description:** This entity provides taxonomic and nomenclatural information about the target species. It also provides information concerning its threat status and legal protection status.

2.9.1. Attributes

Attribute name Type	manda tory	Is rim Description ary enti	
---------------------	---------------	--------------------------------------	--

			fier	
TAXONID_LP	Integer	yes	Yes	Unique taxon identifier according to the one given in the "Standard List (=Lista Patrón)" of Spain (hereafter LP). The Standard List is a a monitored, structured, normalized and agreed list, basic for the proper operation of the Integrated System of Information for the Spanish Inventory of Natural and Biodiversity Heritage. With this list, a given element (i.e. plant, animal, fungus) is named in the same way by all organisms and entities involved in its management. The list is available in: https://www.miteco.gob.es/en/biodiver sidad/servicios/banco-datos- naturaleza/informacion- disponible/BDN_listas_patron.aspx. Please, click on "Lista patrón de las especies silvestres presentes en España" for download. NA values not allowed.
FAMILY	Varchar( 120)	yes	no	Taxon family, in Latin. Initial uppercase required. NA values not allowed.
GENUS	Varchar( 100)	yes	no	Genus name for the taxon. If applied taxonomies among sources differ, Taxonomy in the Standard List prevails. NA values not allowed.
SPECIES	Varchar( 100)	yes	no	Species epithet portion of the scientific name. If applied taxonomies among sources differ, Taxonomy in the Standard List prevails. NA values not allowed.
SPAUTHOR	Varchar( 100)	yes	no	Authority for the species name. NA values not allowed.
SCIENTIFICNAM E_LP	NVarchar (120)	yes	no	Scientific name with author according to the LP. NA values not allowed.
SPECIES_LP	NVarchar (120)	yes	no	Scientific name without author according to the LP. NA values not allowed.
NATIONAL_CAT	Varchar( 30)	yes	no	The Red List category according to national criteria. CR: Critically endangered; EN: Endangered; VU: Vulnerable; NT: Near threatened; LC: Least concern; DD: Data deficient; NE: Not evaluated. NOTE: Use the most recent assessment. NA values not allowed.
LEGSTATUS	Varchar( 30)	yes	no	Informs whether the taxon is legally protected at the European, national or subnational levels. HD: Habitats Directive; NAT: National level; SUB: Subnational level.
DIST_STATUS	Varchar( 30)	yes	no	The distribution status of the taxon within the geographic area of the checklist or inventory, indicating whether it is a National endemic,

				Regional endemic, Cosmopolitan, or Unknown. NOTE: 'Regional' is defined here as a geographic area comprising different countries rather than a sub-unit within a country.
ACCEPTEDTAXON KEY	Integer	yes	no	The GBIF backbone key of the accepted taxon key (taxonkey corresponding to acceptedScientificName GBIF).
ACCEPTEDSCIEN TIFICNAME	NVarchar (120)	yes	no	Accepted scientific name, including authority, according to GBIF backbone. For more information, please visit:

#### 2.9.2. Entity identifiers

Entity identifier name	Attributes	Description
TAXON_ak_1	ACCEPTEDTAXONKEY	

## 2.10. Entity CONSERVATION MEASURES

**Description:** This entity informs about the different conservation measures that are put in place regarding the target population

2.10.1. /	Attributes
-----------	------------

Attribute name	Туре	Is mandatory	Is primary identifier	Description
CONSACTION	Integer	Yes	уes	Indication whether conservation actions related to the population are in place. Use the IUCN classification scheme for conservation actions in place. 0: No conservation actions 1: Monitoring and Planning 2: Land/Water Protection and Management 3: Species Management 4: Education and Legislation 99: Other (elaborate in REMARKS field) NOTE: There

	can be more than one
	answer. For
	example: 1; 3.

#### 2.11. Entity EX SITU CONSERVATION

**Description:** This entity informs about the seed accessions corresponding to the target populations that are preserved in genebanks.

#### 2.11.1. Attributes

Attribute name	Туре	Is mandato ry	Is primar y identifi er	Description
OTHERNU MB	NVarchar(10 0)	yes	yes	Any other identifiers known to exist in ex situ collections for this population. INSTCODE and identifier are separated by a colon without space. Pairs of INSTCODE and identifier are separated by a semicolon without space. Example: INSTCODE:identifier;INSTCODE:identif ier; When the institute is not known, the identifier should be preceded by a colon.

## 2.12. Entity INVENTORY

 ${\sf Description:}$  This entity contains the attributes that are only given to the populations that are selected to be part of the Spanish Inventory of CWR and WFP.

#### 2.12.1. Attributes

Attribute name	Туре	Is mandatory	Is primary identifier	Description
POPID	Integer	yes	yes	The identifier (sequential number or code) that the National Inventory uses to identify each population. Each distinct population should be given a population unique identifier. NOTE: This descriptor is mandatory for upload to EURISCO. NA values not allowed.

	1		1	
PUID	Integer	yes	no	Any persistent, unique identifier (preferably a DOI) assigned to the population so it can be unambiguously referenced at the global level and the information associated with it harvested through automated means. Report only one PUID for each population. The Secretariat of the International Treaty on Plant Genetic Resources for Food and Agriculture (PGRFA) is facilitating the assignment of a persistent unique identifier (PUID), in the form of a DOI, to PGRFA at the accession level. NOTE: This descriptor should be assigned only to those CWR populations that the National Focal Point considers as long-term available sources of germplasm (e.g. the population is being monitored and is potentially available under the terms of the MLS).
NICODE	Integer	yes	no	Code identifying the National Inventory; the Three-letter ISO 3166-1 code of the country preparing the National Inventory. Exceptions are possible if agreed with EURISCO, such as NGB. Example: NLD
MLSSTAT	Integer	yes	no	The status of the in situ accession of the CWR population with

POPSCR Integer yes no The coding scheme proposed or the served process and the served proce					
POPSCRIntegeryesnoof Access and Benefit-sharing of the International Treaty, if available. 0: Not available under the MLS. 1: Vailable under the MLS. 1: Vailable under the MLS. NOTE: The definition of this descriptor in Alercia et al. (2021) refers to the corresponding ex situ accession, but in the CWR-NI it should be applied to the in situ accession. The ex situ accession. Will have its own MLSTART descriptor in in the genebank inventories.POPSCRIntegeryesnoPOPSCRIntegeryesPOPSCRIntegeryesPOPSCRIntegeryesPOPSCRIntegeryesPOPSCRIntegeryesPOPSCR					regards to the
POPSCR     Integer     yes     no     Benefit-sharing of the International Treaty, if available under the MIS. NOTE: The definition of this descriptor in Alercia et al. (2021) refers to the corresponding ex situ accession, but in the CWR-NI is thould be applied to the in situ accession will have its own MLSSTAT descriptor in the genebank inventories.       NUSSTAT descriptor in the genebank inventories.       Nubitat of the occurrence site of the population(s). The coding scheme can be applied either by using the general codes or the more specific codes. Multiple values are separated by a semicolon without space. 20: Farm or cultivated area (21: Field, 22: Orchard, 23: PASWARD, Xitchen or home garden, 24: Fallow land, 25: Pasture, 28: Parkur, 28: Parkur, 28: Parkur, 10: Wild (11: Forest or woodland, 12: Shrubland, 13: Grassland, 14: Desert or tundra, 15: Aquatic habitat) 60: Weedy, disturbed or ruderal habitat (61: Roadside, 62: Field mardin) 99: Other (elaborate in NUMARKS field)					
FOPSCRIntegeryesnoFOPSCRIntegeryesFOPSCRIntegeryesFOPSCRIntegeryesFOPSCRIntegeryesFOPSCRIntegeryesFOPSCRIntegeryesFOPSCRIntegeryesFOPSCRInteger<					
POPSCRIntegeryesnoTreaty, if available under the MLS. 1: Available under the MLS. NOTE: The definition of this descriptor in hlercia et al. (2021) refers to the corresponding ex situ accession, but in the CWR-NI it should be applied to the in situ accession will have its own MLSSTAT descriptor in the genebank inventories.POPSCRIntegeryesnoPOPSCRIntegeryesnoPOPSCRIntegeryesnoPOPSCRIntegeryesnoPOPSCRIntegeryesnoPOPSCRIntegeryesnoPOPSCRIntegeryesnoPOPSCRIntegeryesnoPOPSCRIntegeryesnoPOPSCRIntegeryesnoPOPSCRIntegeryesnoPOPSCRIntegeryesnoPOPSCRIntegeryesnoPOPSCRIntegeryesnoPOPSCRIntegeryesnoPOPSCRIntegeryesnoPOPSCRIntegeryesnoPOPSCRIntegeryesnoPOPSCRIntegeryesnoPOPSCRIntegeryesPOPSCRIntegeryesPOPSCRIntegeryesPOPSCRIntegeryesPOPSCRIntegeryesPOPSCRIntegeryesPOPSCRIntegeryesPOPSCRInteg					
POPSCR Integer yes no The coding scheme POPSCR Integer yes no The COMPACE Scheme POPSCR POPSCR Integer Yes no The COMPACE POPSCR POPSC					
POPSCRIntegeryesnoavailable under the MLS. 1: Available under the MLS. NOTE: The definition of this descriptor in Alercia et al. (2021) refers to the corresponding ex situ accession, but in the CMR-NI it should be applied to the in situ accession will have its own MLSSTAT descriptor in the genebank inventories.ResHabitat of the occurrence site of the population(s). The coding scheme can be applied either by using the general codes or the more specific codes. Multiple values are separated by a semicolon without space. 20: Farm or cultivated area (21: Field, 22: Orchard, 23: Dastand, 14: Desert or undra, 15: Aquatic habitat) 60: Weedy, disturbed or ruderal habitat (61: Roadside, 62: Field margin) 99: Other (elaborate in REMARS field)SAMESTETIntegeryesnoThe coding scheme					_
POFSCRIntegeryesnoPOFSCRIntegeryesnoThe generation11: Notes12: Shrubland, 13: Grassland, 14: Desert or tundra, 15: AquaticPOFSCRIntegeryesnoThe generationStatistical (Statistical (Statis					
POPSCRIntegeryesnoThe generationThe generationPOPSCRIntegeryes<					
POPSCRIntegeryesnoFOPSCRIntegeryesnoThe correst or woodland, 12: Shrubland, 13: Grassland, 14: Desert or woodland, 12: Shrubland, 13: Grassland, 14: Desert or woodland, 12: Shrubland, 13: Grassland, 14: Desert or woodland, 15: Faquatic habitat) 60: Weedy, disturbed or ruderal habitatSAMESTETIntegeryesnoThe coding schemeThe coding schemeCoding schemeThe more specific codes, MultipleSAMESTETJutegeryesPOPSCRIntegeryesPOPSCRIntegeryesSAMESTETIntegeryesNoBackyard, kitchen or home garden, 24: Failow land, 25: Fasture, 28: Park). I) for woodland, 12: Shrubland, 13: Grassland, 14: Desert or woodland, 12: Shrubland, 13: Grassland, 14: Desert or woodland, 12: Shrubland, 13: Grassland, 14: Desert or specific codes or ruderal habitat)SAMESTETIntegeryesnoThe coding schemeThe coding scheme					
POPSCR Integer yes no The coding scheme to should discusse the more specific codes of the more specific code of the point of the more specific codes of the more specific codes of the					
POPSCR Integer yes no The coding scheme to the descriptor in Alercia et al. (2021) refers to the corresponding ex situ accession, but in the CWR-NI it should be applied to the in situ accession will have its own MLSTAT descriptor in the genebank inventories. Habitat of the occurrence site of the population(s). The coding scheme can be applied either by using the general codes or the more specific codes. Multiple values are separated by a semicolon without space 20: Farm or cultivated area (21: Field, 22: Orchard, 23: Description, 24: Fallow land, 25: Fasture, 28: Park). 10: Wild (11: Forest or woodland, 12: Shrubland, 13: Grassland, 14: Desert or tundra, 15: Aquatic habitat) 60: Weedy, disturbed or ruderal habitat (61: Roadside, 62: Field margin) 99: Other (elaborate in RBMARKS field)					
POPSCRIntegeryesnoAlercia et al. (2021) refers to the corresponding ex situ accession, 					
POPSCRIntegeryesno(2021) refers to the corresponding ex situ accession, but in the CWR-NI it should be applied to the in situ accession. The ex situ accession will have its own MMSSTAT descriptor in the genebank inventories.Rabitat of the occurrence site of the population(s). The coding scheme can be applied either by using the general codes or the more specific codes. Multiple values are separated by a semicolon without space. 20: Farm or cultivated area (21: Field, 22: Orchard, 23: Destruct, 23: Pasture, 28: Park). 10: Wild (11: Forest or woodland, 12: Shrubland, 14: Desert or tundra, 15: Aquatic habitat) 60: Weedy, disturbed or ruderal habitat (61: Roadside, 62: Field margin) 99: Other (elaborate in REMARKS field)SAMDETETIntegeryesnoThe coding scheme					_
POPSCR Integer yes no the sector of the more specific codes which are separated by a semicolon without space. 20: Farm or cultivated area (21: Field, 22: Orchard, 23: Pasture, 28: Past					
POPSCR Integer yes no Backgard kitchen or home garden, 24: FOPSCR Integer yes no Backgard kitchen or home garden, 24: Fallow and a second for home garden, 24: Fallow and a second for home garden, 24: Fallow and 25: Forest or woodland, 11: Forest or woodland, 12: Forest or woodland, 13: Forest or woodland, 13: Forest or woodland, 14: Desert or tundra, 15: Aquatic habitat) 60: Wedy, disturbed or ruderal habitat (61: Roadside, 662: Field margin) 99: Other (elaborate in REMMARKS field) The coding scheme					
POPSCRIntegeryesnobut in the CWR-NI it should be applied to the in situ accession will have its own MLSSTAT descriptor in the genebank inventories.Habitat of the occurrence site of the population(s). The coding scheme can be applied either by using the general codes or the pore specific codes. Multiple values are separated by a semicolon without space. 20: Farm or cultivated area (21: Field, 22: Orchard, 23: Backyard, kitchen or home garden, 24: Fallow land, 25: Pasture, 28: Park). 10: Wild (11: Forest or woodland, 12: Shrubland, 13: Grassland, 14: Desert or tundra, 15: Aquatic habitat) 60: Weedy, disturbed or ruderal habitat (61: Roadside, 62: Field margin) 99: Other (elaborate in REMMESTATSAMPSTATIntegerwesnoThe coding scheme					
POPSCRIntegeryesnoit should be applied to the in situ accession. The ex situ accession will have its own MLSSTAT descriptor in the genebank inventories.POPSCRIntegeryesnoHabitat of the occurrence site of the population(s). The coding scheme can be applied either by using the general codes or the more specific codes. Multiple values are separated by a semicolon without space. 20: Farm or cultivated area (21: Field, 22: Orchard, 23: Pasture, 28: Park). 10: Wild (11: Forest or woodland, 12: Shrubland, 13: Grassland, 14: Desert or tundra, 15: Aquatic habitat) 60: Weedy, disturbed or ruderal habitat (61: Roadside, 62: Field margin) 99: Other (elaborate in REMARKS field)SAMPSTATIntegerwasnoThe coding schemeThe coding scheme					-
POPSCRIntegeryesnoapplied to the in situ accession. The ex situ accession will have its own MLSSTAT descriptor in the genebank inventories.POPSCRIntegeryesNoHabitat of the occurrence site of the population(s). The coding scheme can be applied either by using the general codes or the more specific codes. Multiple values are separated by a semicolon without space. 20: Farm or cultivated area (21: Field, 22: Orchard, 23: Backyard, kitchen or home garden, 24: Fallow land, 25: Fasture, 28: Park). 10: Wild (11: Forest or tundra, 13: Grassland, 14: Desert or tundra, 15: Aquatic habitat) 60: Weedy, disturbed or ruderal habitat (61: Roadside, 62: Field margin) 99: Other (elaborate in REMARKS field)SAMPETETUntergeruesno					
POPSCR Integer yes no Backyard, Kitchen or cultivated area (21: Field, 22: Orchard, 23: Baland, 14: Grassland, 14: Desert or tundra, J5: Agutic habitat) Grassland, 14: Desert or tundra, J5: Agutic Habitat) Grassland Habitat) Grassland Habitat) Grassland Habitat) Grassland Ha					
POPSCRIntegeryesnoex situ accession will have its own MLSSTAT descriptor in the genebank inventories.POPSCRIntegeryesnoHabitat of the occurrence site of the population(s). The coding scheme can be applied either by using the general codes or the more specific codes. Multiple values are separated by a semicolon without space. 20: Farm or cultivated area (21: Field, 22: Orchard, 23: Hackyard, kitchen or home garden, 24: Fallow land, 25: Pasture, 28: Park). 10: Wild (11: Forest or woodland, 12: Shrubland, 13: Grassland, 14: Desert or tundra, 15: Aquatic habitat) 60: Weedy, disturbed or ruderal habitat (61: Roadside, 62: Field margin) 99: Other (elaborate in REMARKS field)SAMPETETIntegerwesno					
POPSCRIntegeryesnowill have its own MLSSTAT descriptor in the genebank inventories.POPSCRIntegeryesnoHabitat of the occurrec site of the population(s). The coding scheme can be applied either by using the general codes or the more specific codes. Multiple values are semicolon without space. 20: Farm or cultivated area (21: Field, 22: Orchard, 23: Backyard, kitchen or home garden, 24: Fallow land, 25: Pasture, 28: Park). 10: Wild (11: Forest or woodland, 12: Shrubland, 13: Grassland, 14: Desert or tundra, 15: Aquatic habitat) 60: Weedy, disturbed or ruderal habitat (61: Roadside, 62: Field margin) 99: Other (elaborate in REMARKS field)SAMPSTETIntegeruesno					
POPSCR Integer yes no MLSSTAT descriptor in the genebank inventories. Habitat of the occurrence site of the population(s). The coding scheme can be applied either by using the general codes or the more specific codes. Multiple values are separated by a semicolon without space. 20: Farm or cultivated area (21: Field, 22: Orchard, 23: Backyard, kitchen or home garden, 24: Fallow land, 25: Pasture, 28: Park). 10: Wild (11: Forest or woodland, 12: Shrubland, 13: Grassland, 14: Desert or tundra, 15: Aquatic habitat) 60: Weedy, disturbed or ruderal habitat (61: Roadside, 62: Field margin) 99: Other (elaborate in REMARKS field)					
POPSCRIntegeryesnoin the genebank inventories.POPSCRIntegeryesnoHabitat occurrence site of the population(s). The coding scheme can be applied either by using the general codes or the more specific codes. Multiple values are separated by a semicolon without space. 20: Farm or cultivated area (21: Field, 22: Orchard, 23: Dackyard, kitchen or home garden, 24: Fallow land, 25: Pasture, 28: Park). 10: Wild (11: Forest or woodland, 12: Shrubland, 13: Grassland, 14: Desert or tundra, 15: Aquatic habitat) 60: Weedy, disturbed or ruderal habitat (61: Roadside, 62: Field margin) 99: Other (elaborate in REMARKS field)SAMPSTATIntegeruesno					
POPSCRIntegeryesnoinventories.POPSCRIntegeryesnoHabitat of the occurrence site of the population(s). The coding scheme can be applied either by using the general codes or the more specific codes. Multiple values are separated by a semicolon without space. 20: Farm or cultivated area (21: Field, 22: Orchard, 23: Backyard, kitchen or home garden, 24: Fallow land, 25: Pasture, 28: Park). 10: Wild (11: Forest or woodland, 12: Shrubland, 13: Grassland, 14: Desert or tundra, 15: Aquatic habitat) 60: Weedy, disturbed or ruderal habitat (61: Roadside, 62: Field margin) 99: Other (elaborate in REMARKS field)SAMPSTETIntegeryesno					
POPSCR Integer yes no Habitat of the occurrence site of the population(s). The coding scheme can be applied either by using the general codes or the more specific codes. Multiple values are separated by a semicolon without space. 20: Farm or cultivated area (21: Field, 22: Orchard, 23: Backyard, kitchen or home garden, 24: Fallow land, 25: Pasture, 28: Park). 10: Wild (11: Forest or woodland, 12: Shrubland, 13: Grassland, 14: Desert or tundra, 15: Aquatic habitat) 60: Weedy, disturbed or ruderal habitat (61: Roadside, 62: Field margin) 99: Other (elaborate in REMARKS field)					
POPSCRIntegeryesnooccurrence site of the population (s). The coding scheme can be applied either by using the general codes or the more specific codes. Multiple values are separated by a semicolon without space. 20: Farm or cultivated area (21: Field, 22: Orchard, 23: Backyard, kitchen or home garden, 24: Fallow land, 25: Pasture, 28: Park). 10: Wild (11: Forest or woodland, 12: Shrubland, 13: Grassland, 14: Desert or tundra, 15: Aquatic habitat) 60: Weedy, disturbed or ruderal habitat (61: Roadside, 62: Field margin) 99: Other (elaborate in REMARKS field)SAMPSTATIntegeryesnoThe coding scheme					
POPSCRIntegeryesnothe population(s). The coding scheme can be applied either by using the general codes or the more specific codes. Multiple values are separated by a semicolon without space. 20: Farm or cultivated area (21: Field, 22: Orchard, 23: Backyard, kitchen or home garden, 24: Fallow land, 25: Pasture, 28: Park). 10: Wild (11: Forest or woodland, 12: Shrubland, 13: Grassland, 14: Desert or tundra, 15: Aquatic habitat) 60: Wedy, disturbed or ruderal habitat (61: Roadside, 62: Field margin) 99: Other (elaborate in REMARKS field)SAMPSTREIntegeryesno					
POPSCR Integer yes no The coding scheme (21) Forest or woodland, 12: Shrubland, 13: Grassland, 14: Desert or tundra, 15: Aquatic habitat) 60: Weedy, disturbed or ruderal habitat (61: Roadside, 62: Field margin) 99: Other (elaborate in REMARKS Field)					
POPSCRIntegeryesnocan be applied either by using the general codes or the more specific codes. Multiple values are separated by a semicolon without space. 20: Farm or cultivated area (21: Field, 22: Orchard, 23: Backyard, kitchen or home garden, 24: Fallow land, 25: Pasture, 28: Park). 10: Wild (11: Forest or woodland, 12: Shrubland, 13: Grassland, 14: Desert or tundra, 15: Aquatic habitat) 60: Weedy, disturbed or ruderal habitat (61: Roadside, 62: Field margin) 99: Other (elaborate in REMARKS field)SAMESTATIntegeryesno					
POPSCR Integer yes no either by using the general codes or the more specific codes. Multiple values are separated by a semicolon without space. 20: Farm or cultivated area (21: Field, 22: Orchard, 23: Backyard, kitchen or home garden, 24: Fallow land, 25: Pasture, 28: Park). 10: Wild (11: Forest or woodland, 12: Shrubland, 13: Grassland, 14: Desert or tundra, 15: Aquatic habitat) 60: Weedy, disturbed or ruderal habitat (61: Roadside, 62: Field margin) 99: Other (elaborate in REMARKS field)					_
POPSCR Integer yes no Backyard, kitchen or home garden, 24: Fallow land, 25: Pasture, 28: Park). 10: Wild (11: Forest or woodland, 12: Shrubland, 13: Grassland, 14: Desert or tundra, 15: Aquatic habitat) 60: Weedy, disturbed or ruderal habitat (61: Roadside, 62: Field margin) 99: Other (elaborate in REMARKS field)					
POPSCR Integer yes no Backyard, kitchen or home garden, 24: Fallow land, 25: Porst yes no Backyard, kitchen or home garden, 24: Fallow land, 25: Pasture, 28: Park). 10: Wild (11: Forest or woodland, 12: Shrubland, 13: Grassland, 14: Desert or tundra, 15: Aquatic habitat) 60: Weedy, disturbed or ruderal habitat (61: Roadside, 62: Field margin) 99: Other (elaborate in REMARKS field)					
POPSCR Integer yes no codes. Multiple values are separated by a semicolon without space. 20: Farm or cultivated area (21: Field, 22: Orchard, 23: Backyard, kitchen or home garden, 24: Fallow land, 25: Pasture, 28: Park). 10: Wild (11: Forest or woodland, 12: Shrubland, 13: Grassland, 14: Desert or tundra, 15: Aquatic habitat) 60: Weedy, disturbed or ruderal habitat (61: Roadside, 62: Field margin) 99: Other (elaborate in REMARKS field)					-
POPSCRIntegeryesnovalues are separated by a semicolon without space. 20: Farm or cultivated area (21: Field, 22: Orchard, 23: Backyard, kitchen or home garden, 24: Fallow land, 25: Pasture, 28: Park). 10: Wild (11: Forest or woodland, 12: Shrubland, 13: Grassland, 14: Desert or tundra, 15: Aquatic habitat) 60: Weedy, disturbed or ruderal habitat (61: Roadside, 62: Field margin) 99: Other (elaborate in REMARKS field)SAMPETATIntegeryesnoThe coding scheme					
POPSCRIntegeryesnoseparated by a semicolon without space. 20: Farm or cultivated area (21: Field, 22: Orchard, 23: Backyard, kitchen or home garden, 24: Fallow land, 25: Pasture, 28: Park). 10: Wild (11: Forest or woodland, 12: Shrubland, 13: Grassland, 14: Desert or tundra, 15: Aquatic habitat) 60: Weedy, disturbed or ruderal habitat (61: Roadside, 62: Field margin) 99: Other (elaborate in REMARKS field)SAMPSTATIntegeryesnoThe coding scheme					
POPSCR Integer yes no semicolon without space. 20: Farm or cultivated area (21: Field, 22: Orchard, 23: Backyard, kitchen or home garden, 24: Fallow land, 25: Pasture, 28: Park). 10: Wild (11: Forest or woodland, 12: Shrubland, 13: Grassland, 14: Desert or tundra, 15: Aquatic habitat) 60: Weedy, disturbed or ruderal habitat (61: Roadside, 62: Field margin) 99: Other (elaborate in REMARKS field)					
POPSCRIntegeryesnospace. 20: Farm or cultivated area (21: Field, 22: Orchard, 23: Backyard, kitchen or home garden, 24: Fallow land, 25: Pasture, 28: Park). 10: Wild (11: Forest or woodland, 12: Shrubland, 13: Grassland, 14: Desert or tundra, 15: Aquatic habitat) 60: Weedy, disturbed or ruderal habitat (61: Roadside, 62: Field margin) 99: Other (elaborate in REMARKS field)SAMPSTATIntegeryesno					
POPSCRIntegeryesnocultivated area (21: Field, 22: Orchard, 23: Backyard, kitchen or home garden, 24: Fallow land, 25: Pasture, 28: Park). 10: Wild (11: Forest or woodland, 12: Shrubland, 13: Grassland, 14: Desert or tundra, 15: Aquatic habitat) 60: Weedy, disturbed or ruderal habitat (61: Roadside, 62: Field margin) 99: Other (elaborate in REMARKS field)SAMPSTATIntegeryesno					
POPSCRIntegeryesno(21: Field, 22: Orchard, 23: Backyard, kitchen or home garden, 24: Fallow land, 25: Pasture, 28: Park). 10: Wild (11: Forest or woodland, 12: Shrubland, 13: Grassland, 14: Desert or tundra, 15: Aquatic habitat) 60: Weedy, disturbed or ruderal habitat (61: Roadside, 62: Field margin) 99: Other (elaborate in REMARKS field)SAMPSTATIntegerNesno					
POPSCRIntegeryesnoOrchard, 23: Backyard, kitchen or home garden, 24: Fallow land, 25: Pasture, 28: Park). 10: Wild (11: Forest or woodland, 12: Shrubland, 13: Grassland, 14: Desert or tundra, 15: Aquatic habitat) 60: Weedy, disturbed or ruderal habitat (61: Roadside, 62: Field margin) 99: Other (elaborate in REMARKS field)SAMPSTATIntegeryesno					
POPSCRIntegeryesnoBackyard, kitchen or home garden, 24: Fallow land, 25: Pasture, 28: Park). 10: Wild (11: Forest or woodland, 12: Shrubland, 13: Grassland, 14: Desert or tundra, 15: Aquatic habitat) 60: Weedy, disturbed or ruderal habitat (61: Roadside, 62: Field margin) 99: Other (elaborate in REMARKS field)SAMPSTATIntegerYesno					
SAMPSTATIntegerVesnoor home garden, 24: Fallow land, 25: Pasture, 28: Park). 10: Wild (11: Forest or woodland, 12: Shrubland, 13: Grassland, 14: Desert or tundra, 15: Aquatic habitat) 60: Weedy, disturbed or ruderal habitat (61: Roadside, 62: Field margin) 99: Other (elaborate in REMARKS field)	POPSCR	Integer	ves	no	
SAMPSTATIntegerVespoFallow land, 25: Pasture, 28: Park). 10: Wild (11: Forest or woodland, 12: Shrubland, 13: Grassland, 14: Desert or tundra, 15: Aquatic habitat) 60: Weedy, disturbed or ruderal habitat (61: Roadside, 62: Field margin) 99: Other (elaborate in REMARKS field)		2	-		
SAMPSTATIntegerVesDo10: Wild (11: Forest or woodland, 12: Shrubland, 13: Grassland, 14: Desert or tundra, 15: Aquatic habitat) 60: Weedy, disturbed or ruderal habitat (61: Roadside, 62: Field margin) 99: Other (elaborate in REMARKS field)					
Forest or woodland, 12: Shrubland, 13: Grassland, 14: Desert or tundra, 15: Aquatic habitat) 60: Weedy, disturbed or ruderal habitat (61: Roadside, 62: Field margin) 99: Other (elaborate in REMARKS field) The coding scheme					Pasture, 28: Park).
SAMPSTATIntegerVesDo12: Shrubland, 13: Grassland, 14: Desert or tundra, 15: Aquatic habitat) 60: Weedy, disturbed or ruderal habitat (61: Roadside, 62: Field margin) 99: Other (elaborate in REMARKS field)					10: Wild (11:
SAMPSTATIntegerVesDo12: Shrubland, 13: Grassland, 14: Desert or tundra, 15: Aquatic habitat) 60: Weedy, disturbed or ruderal habitat 					
Grassland, 14: Desert or tundra, 15: Aquatic habitat) 60: Weedy, disturbed or ruderal habitat (61: Roadside, 62: Field margin) 99: Other (elaborate in REMARKS field) The coding scheme					
SAMPSTATIntegerVesno15: Aquatic habitat) 60: Weedy, disturbed or ruderal habitat (61: Roadside, 62: Field margin) 99: Other (elaborate in REMARKS field)SAMPSTATIntegerVesno					
habitat) 60: Weedy, disturbed or ruderal habitat (61: Roadside, 62: Field margin) 99: Other (elaborate in REMARKS field) The coding scheme					Desert or tundra,
SAMPSTAT       Integer       yes       no       disturbed or ruderal habitat (61: Roadside, 62: Field margin) 99: Other (elaborate in REMARKS field)					15: Aquatic
SIMPSTRT     Integer     ves     no     ruderal habitat (61: Roadside, 62: Field margin) 99: Other (elaborate in REMARKS field)					habitat) 60: Weedy,
SIMPSTIT     Integer     ves     no     (61: Roadside, 62: Field margin) 99: Other (elaborate in REMARKS field)					disturbed or
SIMPSTIT     Integer     Ves     no     Field margin) 99: Other (elaborate in REMARKS field)					ruderal habitat
Other (elaborate in REMARKS field)       SIMPSTIT     Integer					(61: Roadside, 62:
REMARKS field)       SIMPSTIT     Integer     Ves     no     The coding scheme					_
SIMPSTIT Integer ves no The coding scheme					
					REMARKS field)
proposed can be	СУМРСШУШ	Integor	VAS	<b>n</b> 0	The coding scheme
	SAMESIAL	THREAFT	уср	110	proposed can be

				applied by using the general codes or the more specific codes. 100: Wild (110: Natural, 120: Semi- natural/wild, 130: Semi-natural/sown). 200: Weedy. 999: Other (elaborate in REMARKS field). NOTE: Use 100 for wild populations, unless there is specific information indicating its semi-natural status.
SITEPROT	Integer	уes	no	Indicate whether the site is protected under any legal or official protection. 0: not protected; 1: strict nature reserve; 2: wilderness area; 3: national park; 4: natural monument or feature; 5: habitat/species management area; 6: protected landscape/seascape; 7: protected area with sustainable use of natural resources. 8: other effective conservation measures
STORAGE	Integer	yes	no	Type of germplasm storage. For in situ CWR populations this descriptor should always have the value 60.

#### 2.12.2. Entity identifiers

Entity identifier name	Attributes	Description
INVENTORY_ak_1	PUID	

## 3. Entity relationships

## 3.1. Entity relationship HERBARIUM\_RECORD

RECORD	1*	HERBARIUM
	<->	

## 3.2. Entity relationship RECORD\_SITEDESCRIPTION

SITEDESCRIPTION	11	RECORD
	<->	

## 3.3. Entity relationship RELATEDCROP\_TAXON

TAXON	1*	RELATEDCROP
	<->	

## 3.4. Entity relationship TAXON\_USES

TAX_USES	*1	TAXON
	<->	

#### 3.5. Entity relationship LINKS\_POPULATION

POPULATION	1*	LINKS
	<->	

## 3.6. Entity relationship RECORD\_POPULATION

POPULATION	1*	RECORD
	<->	

## 3.7. Entity relationship RECORD\_TAXON

TAXON	1*	RECORD
	<->	

## 3.8. Entity relationship EX SITU CONSERVATION\_POPULATION

POPULATION	1*	EX SITU CONSERVATION
	<->	

## 3.9. Entity relationship INVENTORY\_MANAGEMENT

MANAGEMENT	1*	INVENTORY
	<->	

## 3.10. Entity relationship CONSERVATION MEASURES\_INVENTORY

INVENTORY	1*	CONSERVATION MEASURES
	<->	

#### 4. Areas

#### 4.1. Area Taxon Information

- 4.1.1. Entities
  - TAX\_USES
  - RELATEDCROP
  - TAXON
- 4.1.2. Entity relationships
  - RELATEDCROP\_TAXON
  - TAXON\_USES

#### 4.2. Area Population Information

- 4.2.1. Entities
  - POPULATION
  - MANAGEMENT
  - LINKS
  - CONSERVATION MEASURES
  - EX SITU CONSERVATION
  - INVENTORY

#### 4.2.2. Entity relationships

- LINKS\_POPULATION
- EX SITU CONSERVATION\_POPULATION
- INVENTORY\_MANAGEMENT
- CONSERVATION MEASURES\_INVENTORY

#### 4.3. Area Observation records

- 4.3.1. Entities
  - HERBARIUM
  - SITEDESCRIPTION
  - RECORD
- 4.3.2. Entity relationships
  - HERBARIUM\_RECORD
  - RECORD\_SITEDESCRIPTION